

Peel2041 Regional Official Plan Review

Provincial Greenbelt Plans



What are the provincial greenbelt plans?

The Greenbelt Plan, Oak Ridges Moraine Conservation Plan and Niagara Escarpment Plan were introduced to minimize the encroachment of urban development and ensure the protection of the agricultural lands as well as the natural environment surrounding the Greater Golden Horseshoe.

What is the Region doing?

- Supporting agricultural systems planning to strengthening the agricultural sector
- Supporting natural heritage and water resource systems planning
- Integrating infrastructure and land use planning, including stormwater management
- Recognizing the role of the natural environment in mitigating climate change
- Revising and introducing new mapping to reflect updates to the provincial plans

Why are provincial greenbelt plans important?

- The Greater Golden Horseshoe contains some of the most ecologically and hydrologically significant natural environments and scenic landscapes, including the Oak Ridges Moraine and the Niagara Escarpment
- These areas provide Peel and the surrounding area with drinking water, habitat for many species of animals and plants, recreational opportunities, and fertile soil for productive farmland

Regional Official Plan policies will...

- Conform and implement the Provincial policy direction within the three Provincial Greenbelt Plans
- Provide direction to the local municipalities to protect agricultural lands, enhance natural features and areas, preserve cultural heritage and support recreation



How can I stay involved?

Follow @regionofpeel twitter page or request notification at planpeel@peelregion.ca

Provincial Greenbelt Plans





How are provincial greenbelt plan policies formed?


In 2017, all three of the Provincial Greenbelt Plans were updated and are being reviewed to ensure continued Regional Official Plan conformity.


A Place to Grow, together with the Greenbelt Plan, Oak Ridges Moraine Conservation Plan, and the Niagara Escarpment Plan, are Provincial land use plans which provide detailed and geographically-specific policies, including Peel Region, to meet certain objectives, such as managing growth, and protecting agricultural lands and the natural environment.

Changes to Provincial Greenbelt Plans mapping is being updated in accordance with the updated Provincial plans.









Provincial Greenbelt Plans

Provincial Land Use Plans





Follow @regionofpeel twitter page or request notification at planpeel@peelregion.ca

