

REPORT Meeting Date: 2020-02-27 Regional Council

For Information

DATE: February 19, 2020

REPORT TITLE: AN OVERVIEW OF THE PROVINCIALLY SIGNIFICANT EMPLOYMENT

ZONES FRAMEWORK AND IMPLICATIONS FOR THE PEEL SETTLEMENT AREA BOUNDARY EXPANSION STUDY

FROM: Andrew Farr, Acting Commissioner of Public Works

OBJECTIVE

To provide an overview of the provincially significant employment zones framework, Peel's consultation with the Province on the matter, and to characterise key implications for the Peel 2041 Municipal Comprehensive Review.

REPORT HIGHLIGHTS

- Provincially significant employment zones (PSEZ) are in-effect through the Growth Plan, 2019, and are intended to identify employment areas, protect them for the longer term, and act as an economic development tool.
- The Province has consulted with municipalities and private parties to refine the provincially significant employment zones since their introduction in January 2019, and revised the mapping in May 2019, and December 2019.
- The Province is commencing the last phase of the PSEZ process to determine the policy implementation framework for the PSEZ.
- This report provides additional information including implications of the PSEZ changes on the Peel 2041 Municipal Comprehensive Review.
- One key change discussed is the extension of Zone 15 west of the existing Bolton settlement boundary which necessitates further study of the area in relation to growth to 2041, employment land needs, and the ongoing settlement area boundary expansion study.
- Regional Council has also requested a delegation from Ministry of Municipal Affairs and Housing staff to further describe the PSEZ framework and refinement process.

DISCUSSION

1. Background

In January 2019, the Ministry of Municipal Affairs and Housing (the Province) released proposed changes to the Growth Plan for the Greater Golden Horseshoe, 2017 (Growth Plan, 2017) to address key issues in securing more housing supply, jobs, and business investments in Ontario. An important change to the Growth Plan, 2017 was the introduction of 31 provincially significant employment zones (PSEZ), six of which are in Peel. Over the last year, the Province has consulted with municipalities and private parties to refine the

PSEZ, to which Peel has submitted responses. With the PSEZ now in-effect via the Growth Plan, 2019, the Province most recently released revisions to the zone boundaries on December 20, 2019.

On January 9, 2020, Regional Council passed Resolution 2020-22 requesting that staff bring forward a report to provide an overview of the provincially significant employment zones framework. This report is in response to the resolution.

2. The PSEZ Framework and Process Timeline

Six different PSEZ are located in employment areas across the Region of Peel (Zones 13 to 18). These extend through all three local municipalities and adjacent jurisdictions, as shown on the map in Appendix I. The PSEZ are intended to identify key employment areas, protect them for the longer term, and act as an economic development tool. The Growth Plan, 2019 defines PSEZ as:

Areas defined by the Minister in consultation with affected municipalities for the purpose of long-term planning for job creation and economic development. Provincially significant employment zones can consist of employment areas as well as mixed-use areas that contain a significant number of jobs.

While municipalities already designate employment areas in official plans, the PSEZ provide an additional planning policy layer of protection for lands which contribute a significant number of jobs and economic output on a Provincial scale. The Province has advised that they used several criteria to identify such employment areas as PSEZ. The lands must:

- be located near infrastructure for major transportation or movement of goods
- have a high concentration of employment
- have a high economic impact or play an economic or strategic role to the region
- be vulnerable to conversion to non-employment uses (for example, to residential homes)
- include development potential for employment uses (for example, large lots for commercial purposes)
- share a common border with an existing zone
- be located inside the settlement area and not in the Greenbelt
- not be under appeal at the Local Planning Appeal Tribunal

The Province outlined a three-phase process to guide the refinement of the PSEZ:

- Phase 1 As of January 2019, the Province would receive requests for refinement of the proposed PSEZ mapping in Amendment #1 to the Growth Plan, 2017 and make minor updates to reflect alignment with municipal official plans.
- Phase 2 Upon the May 2019 release of the refined mapping in the Growth Plan, 2019, the Province would consult on requests received during the Amendment #1 consultation period and accept new requests for reconsideration; and lastly

 Phase 3 – The Province would consult with stakeholders on the long-term vision and policy implementation for these zones and how these can be used as tools for investment, infrastructure planning, and economic development.

The Province advised that any changes to PSEZ mapping would be undertaken in consultation with municipalities, based on existing land use designations, and existing settlement areas. The Province may review and update PSEZs in response to a municipal or other request; ultimately the Minister is the approval authority. Consultation was undertaken with municipalities and private land owners on this basis. Peel staff prepared comments on the proposed PSEZ mapping and policy framework in consultation with local municipalities, and submitted them in February, March, and again in September 2019. The associated documentation is available on the Region of Peel website and is linked in Appendix II.

3. Key PSEZ Boundary Changes and Outstanding Policy Matters

Employment Planning and Major Transit Station Areas

Lands designated as PSEZ are protected from conversion to non-employment uses, except where proven to be appropriate through a full municipal comprehensive review. The Growth Plan policy framework provides stronger protection for employment conversions; however, other policy implications are unknown until the Provincial Phase 3 work is completed. For example, it is unclear how land use planning in Major Transit Station Areas (MTSAs) which intersect the PSEZ may be affected (i.e. Clarkson GO, the Brampton Queen Street corridor etc.). To complete comprehensive planning, more information is required regarding the inclusion of mixed, commercial, and institutional uses.

Additional PSEZ Lands Beyond the 2031 Settlement Boundary

The most recent update to PSEZ Phase 2 mapping was released on December 20, 2019. The current map reflects a number of Peel requests for refinement but also added extensive lands to PSEZ Zone 15, west of the 2031 Bolton settlement area as shown in Appendix III. This 709.9-hectare extension of the PSEZ now includes the Bolton Residential Expansion Study (BRES) Option 5, Option 6 the Triangle Lands (Regional Council adopted and under appeal at the Local Planning Appeal Tribunal), and additional lands bounded approximately by Healey Road to the north, the Greenbelt to the west, and Mayfield Road to the south. Regional staff did not request this change.

This additional area of potential employment land may be compared with recent settlement expansions and future needs which have been considered through comprehensive planning exercises.

- The Coleraine West Employment Lands (Regional Official Plan Amendment 28) accommodate employment growth to 2031 on approximately 200 hectares of land located on the western edge of Bolton; and
- The Region of Peel's draft municipal growth allocation indicated approximately 1,300 hectares is required to accommodate forecasted population and employment growth to 2041. Of this area, the employment land need is between 550 and 750 hectares in order to accommodate about 15,000 to 20,000 jobs on new greenfield area in Caledon based on Growth Plan, 2017 policies.
- Considering the Growth Plan, 2019 changes to the minimum intensification target (from 55% and 60% to 50% annually) and minimum designated greenfield area density target (from 80 people and jobs per hectare to 50 people and jobs per hectare), Peel may have increased 2041 land needs. Land budget work is ongoing and will be the subject of future reporting to Council.

The Region of Peel Settlement Area Boundary Expansion (SABE) Study is underway as part of the Peel 2041 Municipal Comprehensive Review to identify the lands to accommodate this growth and must now consider the additional PSEZ.

Peel staff will continue to monitor this Provincial initiative and consider implications on policy matters including MTSAs, employment conversions, employment policy, employment area mapping, the SABE Study, and the ongoing appeal of the Regional Official Plan Amendment 30 lands (BRES Option 6) at the Local Planning Appeal Tribunal (LPAT).

4. Settlement Area Boundary Expansion Study Update

The Region's Settlement Area Boundary Expansion Study is being undertaken to determine the appropriate location(s) for additional community (residential) and employment lands in the Town of Caledon to accommodate forecasted growth to 2041. A consultant team has been retained to undertake this work, led by Hemson Consulting. The study is being undertaken in four phases, with the key deliverables in each phase as follows:

- Phase 1: Conduct background review, prepare draft criteria and identify the draft Focused Study Area.
- Phase 2: Undertake several technical studies on the Focused Study Area
- Phase 3: Propose potential settlement boundary expansion area(s) based on the results of the technical studies
- Phase 4: Recommend the final settlement boundary expansion areas and policies through recommended amendments to the Region of Peel Official Plan.

Regional staff have been working closely with local municipal staff through preparation of the scope of the study as well as on the work undertaken to date and will continue throughout the study informally as well as through participation at project team meetings to be held at key milestones. Broad consultation with the public and other stakeholders will be undertaken in each phase of the study.

Phase 1 of the study is almost complete, as draft criteria and a draft Focused Study Area have been prepared. The draft criteria were prepared based on the results of a workshop that was held in November 2019. Approximately 40 people participated in the workshop including regional staff and stakeholders, including representatives from all three lower-tier municipalities in Peel (Mississauga, Brampton, and Caledon) and consultants who are assisting with the Peel 2041 studies. Broad public and stakeholder consultation on these two deliverables will be undertaken in February and early March. A briefing memo has been included as Appendix IV that outlines the study process and timelines in more detail and includes the draft criteria and delineation of the draft Focused Study Area.

The Focused Study Area will be reviewed in detail through the supportive technical assessments undertaken through Phase 2. The results of the technical assessments will inform selection of the settlement expansion area(s) from within the Focused Study Area.

Staff will continue to update Council on the results of the public consultation and status of the Settlement Area Boundary Expansion Study throughout the process.

CONCLUSION

Entering the Provincial PSEZ Phase 3 work, Regional staff will continue to consult with the Province on the evolution of this process and on the longer-term vision of the zones. Key objectives establishing a PSEZ policy framework for Peel, addressing outstanding employment area refinement requests, monitoring implications for the Peel 2041 work plan, and the ongoing LPAT appeal of ROPA 30. The Region may request changes to the PSEZ mapping through our Peel 2041 MCR, though the ultimately the Minister is the approval authority. Regional staff will report back to Council as appropriate.

Andrew Farr, Acting Commissioner of Public Works

Approved for Submission:

N. Polsinelli, Interim Chief Administrative Officer

APPENDICES

Appendix I: Map of Provincially Significant Employment Zones in Peel

Appendix II: List of Region of Peel Submissions to the Province

Appendix III: Map of PSEZ Lands Outside of the 2031 Settlement Boundary

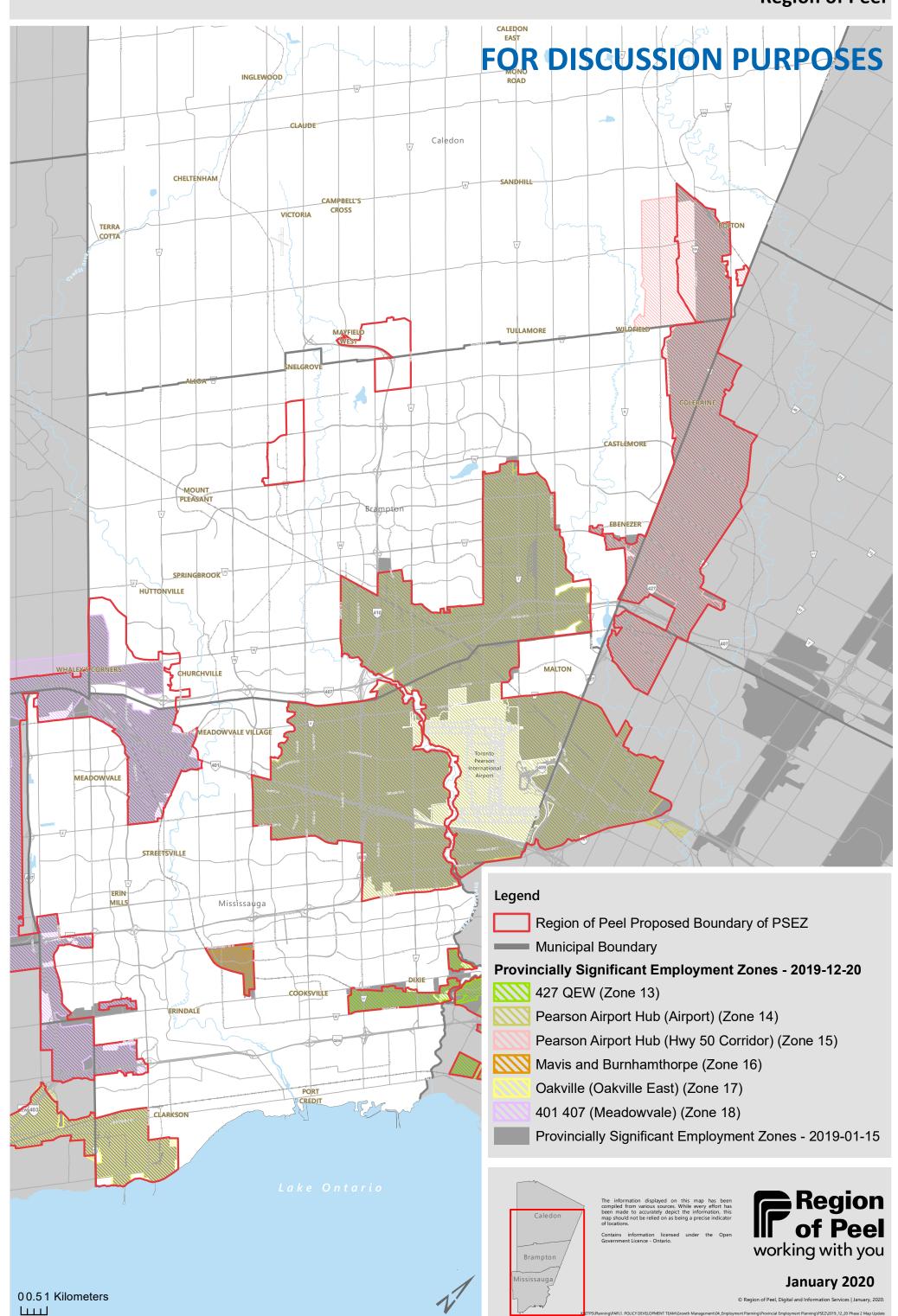
Appendix IV: Settlement Area Boundary Expansion Study Briefing Memo, Draft Criteria, and

Draft Focused Study Area Map

For further information regarding this report, please contact Adrian Smith, RPP, Acting Chief Planner & Director, Regional Planning and Growth Management, Extension 4047, Adrian.smith@peelregion.ca.

Authored By: Joy Simms, Intermediate Planner, Regional Planning and Growth Management

Provincially Significant Employment Zones (PSEZ) - Comparison of January 2019 to December 2019 Region of Peel



APPENDIX II AN OVERVIEW OF THE PROVINCIALLY SIGNIFICANT EMPLOYMENT ZONES FRAMEWORK

LIST OF REGION OF PEEL SUBMISSIONS TO THE PROVINCE

All documents listed below are available on the Region of Peel's "Provincial Drivers" webpage under the "Provincially Significant Employment Zones" heading here: www.peelregion.ca/planning/officialplan/provincial-drivers.htm.

February 28, 2019	Regional staff presented comments on the proposed PSEZ to Regional Council on February 28, 2019 and submitted them to the Province on that day.
March 28, 2019	Following a coordinated review of the PSEZ with local municipal staff Peel staff's detailed comments and requests for mapping refinement were submitted to the Province on March 28, 2019.
September 10, 2019	Following the revised PSEZ mapping of May 2019, Peel staff submitted detailed comments to the Province on September 10, 2019 as supporting material for a meeting to occur the next day. The Province also shared private requests for refinement received up to September 3, 2019.

AN OVERVIEW OF THE PROVINCIALLY SIGNIFICANT EMPLOYMENT ZONES FRAMEWORK



Public Works

Adrian Smith To:

Acting Director and Chief

Planner

Regional Planning and **Growth Management**

Tara Buonpensiero From:

Principal Planner Regional Planning and **Growth Management**

Date:

January 14, 2019

Subject: Settlement Area Boundary

Expansion Study Update

The purpose of this memo is to outline the work completed to date on the Region's Settlement Area Boundary Expansion Study and outline the next steps.

Background

The Region's Settlement Area Boundary Expansion Study is being undertaken to determine the appropriate location(s) for the additional community (residential) and employment lands in the Town of Caledon to accommodate growth to 2041. The study is being undertaken by a team of consultants led by Hemson Consulting. The study commenced in October 2019 and is being undertaken in four phases as outlined on Figure 1.

Figure 1: Settlement Area Boundary Expansion Phases and Consultation



Regional staff have been working closely with local municipal staff through preparation of the scope of the study as well as on the work undertaken to date. As the study progresses, draft materials will be provided to local municipal staff and other stakeholders through their participation on the Project Team. Broad consultation with the public and other stakeholders will be undertaken in each phase of the study.



9.6-11

AN OVERVIEW OF THE PROVINCIALLY SIGNIFICANT EMPLOYMENT ZONES FRAMEWORK



Status of the Settlement Area Boundary Expansion Study

Phase 1 is now complete with the consultant delivering draft evaluation criteria and a draft focused study area.

Public Works

Draft Criteria to Establish the Focused Study Area

The draft criteria were established based on the results of a workshop that was held in November 2019. Approximately 40 people participated in the workshop including regional staff and stakeholders, including representatives from all three lower-tier municipalities in Peel (Mississauga, Brampton, and Caledon) and consultants who are assisting with the Peel 2041 studies. The draft criteria for establishing the Focused Study Area have been summarized by theme as follows:

- → Climate Change climate change mitigation and adaption as well as community resiliency are overarching principles that will be considered as part of all the supporting technical studies. A specific energy management assessment will be undertaken on the FSA to make recommendations on settlement expansion areas that best support greenhouse gas (GHG) reductions.
- → Environmental Protection and Natural Resources environmental features such as Natural Heritage, Water Resource Systems, Key Hydrological Features, Mineral Aggregates and other matters of importance have been considered in defining the FSA. The FSA will need to be large enough to accommodate future growth, recognizing that some areas cannot be developed due to environmental and natural resource factors.
- → Agriculture the FSA considers the inter-connected elements that create a viable, thriving Agricultural System and allow locations to be tested to avoid, or minimize or mitigate, impact on farmland and agricultural activities.
- → **Growth Management** the appropriate location of growth and development, including the amount of land needed to accommodate population and employment targets to 2041, have been considered in defining the FSA.
- Economic Development existing and future employment opportunities, recognizing the influence of broader regional economic trends, have been considered in selecting the FSA.
- → Infrastructure, Services and Cost of Growth the size and location of the FSA considers existing and planned infrastructure and services. Fiscal impacts of growth will assess the ability of the Region to pay for the associated costs in a financially sustainable manner.
- → **Public Consultation** on the FSA and subsequent phases of the study must allow for meaningful consultation on the SABE with a range of stakeholders, including the general public, First Nations and Métis, and others.

A table outlining the criteria in more detail is attached as Appendix A.

In order to refine the study area from the Focused Study Area to the potential settlement expansion area(s), the criteria will be refined to consider the results of the supporting technical studies.



AN OVERVIEW OF THE PROVINCIALLY SIGNIFICANT EMPLOYMENT ZONES FRAMEWORK




Public Works

Draft Focused Study Area

Based on the draft criteria above, a draft of the Focused Study Area has been proposed. As shown on Figure 2, the size of the Focused Study Area is considerably larger than the land area needed to accommodate future growth to 2041.

Figure 2: Area of Focused Study Area Comparted to Area of Land Needed to Accommodate Growth from 2031-2041



Based on the land needs assessment and forecasting work undertaken to date, approximately 550 ha of land is required to accommodate future residential growth and between 550 and 750 hectares of land is required to accommodate future employment growth for a total of approximately 1,300 ha. Given the reduced intensification and density targets included in the 2019 Growth Plan, the municipal allocation and land needs assessment is currently being updated. As outlined on Figure 1, Phase 2 of the study includes undertaking several technical studies to inform selection of potential settlement area boundary expansions.

Appendix B of this report shows the draft Focused Study Area.

Next Steps

Three public consultation sessions are planned for the overall Peel 2041 study at the beginning of March 2020. The draft criteria and Focused Study Area will be presented to the public for review and comments at that time. This will conclude Phase 1 of the study.

The consultant team for the Settlement Area Boundary Expansion Study will begin undertaking the Phase 2 technical studies on the Focused Study Area.

Staff will continue to update Council on the results of the public consultation and status of the Settlement Area Boundary Expansion Study throughout the process.



9.6-13

AN OVERVIEW OF THE PROVINCIALLY SIGNIFICANT EMPLOYMENT ZONES FRAMEWORK



Appendix A: Draft Criteria used to Identify the Focused Study Area

Public Works

#	Theme	Criteria Considered when Identifying the Focused Study Area			
1	Growth Management	 a) Must be in Caledon. b) Contain sufficient land to accommodate residential and employment growth to 2041. c) Must be larger than the required settlement boundary expansion area. d) Must be at a scale to allow technical studies to be undertaken at a Regional scale. e) Should make use of the location and capacity in existing and planned infrastructure and public service facilities, including transit services. f) Should enable planning for infrastructure to achieve sustainable development. g) Should include areas that are logical and contiguous additions to existing settlement areas. 			
2	Infrastructure, Services and Cost of Growth	 a) Should consider cost and timing of Region's long-term capital development plans. b) Should be at a scale to provide options to avoid areas with high potential to negatively impact quality and quantity of water. c) Should be at a scale to provide options to evaluate and avoid areas where high concentrations of key hydrologic features and areas occur to maximize opportunities to avoid negative impacts. d) Should be at a scale to provide infrastructure options that minimize negative impacts on key hydrologic features and areas. e) Should enable fiscal impact analysis of potential SABE to be undertaken and minimize cost of services while and ensuring that growth pays for itself to the extent possible. f) Should allow for existing transit services to be optimized and/or extended to support new development. g) Should consider adjacency of lands to the GTA West Corridor for establishing a boundary. h) Should allow for options to consider planned infrastructure investments. 			
3	Economic Development and Growth Management	 a) Should allow new employment lands to be well-connected to existing and planned employment areas in Peel and, more broadly, the regional economy. b) Should allow new employment lands to connect to existing and planned transit services. c) Should allow for connectivity between new employment areas and major transportation infrastructure investments, particularly the GTA West Corridor and existing major goods movement facilities and corridor. 			



AN OVERVIEW OF THE PROVINCIALLY SIGNIFICANT EMPLOYMENT ZONES FRAMEWORK

9.6-14



Public Works

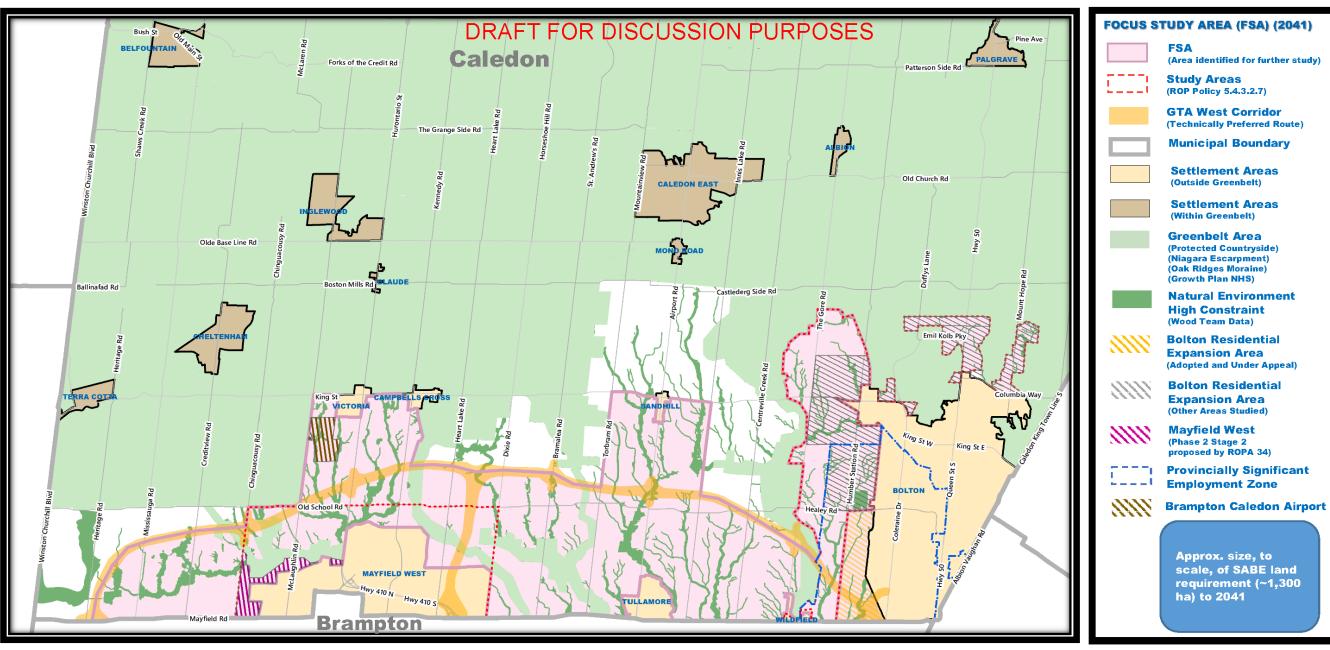
#	Theme	Critoria Considered when Identifying the Eccused Study			
"	THEME	Criteria Considered when Identifying the Focused Study Area			
4	Environmental Protection and Natural Resources	hydro	d enable options to avoid, where possible, key logic areas and the Natural Heritage System for rowth Plan.		
		conce	d enable options that avoid areas with high entration of significant natural heritage systems, logical features that support the water resource m, and natural hazards (as identified by the PPS).		
		direct syste resou the P	d enable options to be evaluated that generally development outside significant natural heritage ms, hydrological features that support the water rce system and natural hazards (as identified by PS), or if not possible, minimize and mitigate cts in accordance with Provincial guidelines.		
		to mir which Reso aggre	d enable options to be evaluated that avoid impact neral aggregate resources (as defined by the PPS) includes the High Potential Mineral Aggregate urce Areas or areas that would preclude or hinder gate extraction within High Potential Mineral egate Resource Areas.		
			d not include any areas within the Greenbelt Area.		
5	Agriculture a) Must allow options to be evaluated, producted determined to avoid or minimize and responsible to the Agricultural System, including principles.		allow options to be evaluated, prioritized and mined to avoid or minimize and mitigate impact on gricultural System, including prime agriculture, and avoid fragmented linkages between such.		
		possi opera	allow for options that avoid, or if avoidance is not ble, minimize and mitigate impact to livestock tions and the agri-food system.		
6	Climate Change	climate zero e	Size and location of FSA must allow Region to adapt to climate change and mitigate/avoid emissions to facilitate zero emissions carbon communities.		
7	Public Consultation	munic	Must allow for meaningful feedback from lower-tier municipalities, other public agencies, First Nations, as well as the general public on size and location of SABE.		





Appendix B: Draft Focused Study Area

Public Works



Disclaimer: This map has been developed for the Settlement Area Boundary Expansion (SABE) Study and represents an area to be studied for the purpose of identifying a SABE. For additional information, please refer to the Settlement Area Boundary Expansion Study Phase A: Focus Study Area report.

Note:

- (1) There may be opportunities to expand rural settlements outside the FSA as part of the SABE Study.
- (2) Other natural environmental constraints not identified on this map, including features not captured through existing mapping and potential buffers, will be identified through further analysis and may further limit development.
- (3) ROP Policy 5.4.3.2.7 as it relates to the area surrounding Bolton is under appeal.
- (4) The \sim 1,300 ha SABE is based on a draft land needs assessment which is under review.

